NATIMUK TOWN PROFILE 2022



Natimuk was originally Natimuk Creek, renamed Natimuk in 1884. Its name comes from the Traditional Language word for "little lake" or "little creek". Located in the Horsham Rural City Shire 24.7kms from Horsham and 70.3kms from Edenhope.

The completely unique community of Natimuk is heavily influenced by the presence of Mt Arapiles, visible across the rich arable plains that surround the town. An international rock climbing destination, Mt Arapiles has drawn many climbers, mountaineers and international guides to base themselves in what has always been a prosperous and significant settlement. A mixed community of farming families, retirees, climbers and Horsham-based professionals contribute to a diverse community with a rich cultural life, culminating in the biennial Nati Frinj Festival. Community and sporting facilities are well used. The Nati Pub is a significant hub for community life.

WHO IS NATIMUK?



Population 548



Country of Birth (Other than Aus) England, India, Ireland, The Philippines and China

The median age is 54



Households **36.4%** Single Person **62.2%** Family



6.2% of Households speak a language other than English

Families

- Couple without children 61%
- Couple with children 33.8%
- One Parent 10.3%

WWHS IN NATIMUK

Facilities: Residential Aged Care

Services:

- Community Nursing
- Diabetes Education
- Dietetics
- Exercise Groups
- Health Education & Promotion
- Occupational Therapy
- Packaged Care
- Physiotherapy
- Podiatry
- Social Work
- Speech Therapy
- Social Support Group

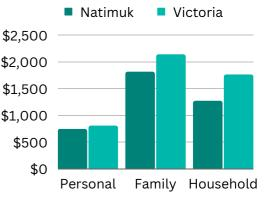
Top Employment Industries

- Hospitals / Health Services
- Other Grain Growing
- Local Government Administration
- Pubs, Taverns and Bars
- Secondary Education



are Aboriginal or Torres Strait Islander

Median Weekly Income



NATIMUK IS KNOWN FOR:

Nearby Mount Arapiles, Nati Frinj, sheep, Goatfest climbing film festival, nearby Lake Charlegark's country music festival, grain, Triple J's One Night Stand in 2004



We acknowledge that Natimuk is located on the Traditional Lands of the Wotjobaluk, Jaadwa, Jadawadjali, Wergaia and Jupagulk people, and pay our respects to their elders past, present and emerging.



HOW HEALTHY IS NATIMUK'S LGA (HORSHAM RURAL CITY COUNCIL)?

Traditionally, health has been measured in rates of illness and disease. When people experience these it can have a larger impact on other aspects of their lives and on society. This is known as the burden of disease. There are systems of reporting that can give high-level information about the burden of disease to local government or post-code areas. These include the following sources: ABS Census, PHIDU Social Health Atlas of Australia, VAHI Victorian Population Health Survey, Dental Health Services Victoria Oral Health Profiles and data from the Crime Statistics Agency.

5 year olds with full immunisation

97.5%



9.1% of adults have been diagnosed with heart disease

Potentially preventable hospital admissions is 3% above the national



526 policerecorded family incidents in 2022



lost due to premature deaths is 48% above the national average

Potential years of life

6.6% have a profound or severe disability



CANCER

5.7%

60.7%

Median age

at death

of adults have cancer (inc. remission) *

participate in breast

screening

48.7%

average

participate in bowel screening

54.5%

participate in cervical screening

4.9% of adults have ever been diagnosed with Type 2 Diabetes



Adults with anxiety or depression

Females - 36.1% Males - 30.6%

9.3% of adults have three or more selected (see page 4) chronic diseases ¹

Children with at least one decayed, missing or filled baby or adult tooth



28% - 0-5 vears 60% - 6 years **59%** - 12 years

In the Horsham Rural City Council:

- People have similar rates as the state in cancer screening participation
- The rate of females having anxiety or depression is higher than males, which is the same as the state. The proportion of females is similar in Horsham Rural City Council to the states
- The proportion of males having anxiety or depression is higher in Horsham Rural City Council compared to the state
- Hospital admissions for preventable conditions is similar to the Australian average
- Police-reported family incidents is double the state rate
- Children with tooth decay at public services is similar to the state, except 12 year old's which is the same as the state

This comparison highlights the areas most in need of improvement for Horsham Rural City Council. Some things that could be done to help in these areas are:

- Increased education on gender equality
- Greater prevention of family violence
- More mental health services

^{*}Data at town level not LGA

WELLBEING IN NATIMUK'S LGA (HORSHAM RURAL CITY COUNCIL)

Wellbeing is derived from far more than physical health. Other factors – the social determinants of health – also impact on both physical and mental wellbeing. Once again, national and state-wide data can give us a high level picture of wellbeing in Natimuk.







Highest level of Educational Attainment*

Bachelor Degree and above	22.8%
Advanced Diploma and Diploma	7.5%
Certificate III or IV	17.4%
Year 10,11 or 12	26.3%
Certificate I or II	0%
Year 9 or below	9.7%

of people 65 and over have a Senior Health Card

6.5% Receive long-term unemployment benefit

Low income, welfare-dependent families (with children)

15.2% current smokers (daily and occasional)

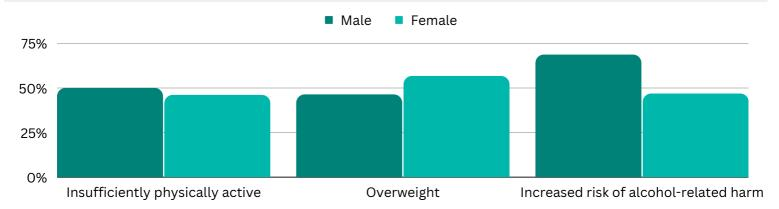


16.5% consume sugar-sweetened soft drinks daily



53.4% do not meet dietary guidelines for either fruit or vegetable consumption





Key differences in the Horsham Rural City Council Local Government Area compared to state averages are:

- Higher proportion of males who are insufficiently active
- Higher proportion of females and a lower proportion of males who are overweight
- Higher proportion of sugar sweetened daily soft drink consumption

While this data is collected at the Local Government Area level, when considered in the context of Natimuk's demographics, some key influencing factors are:

- There is a significant proportion of older adults who may have mobility issues or limited ability to participate in physical activity
- Access to fast food due to the close proximity to Horsham which has a larger number of fast food outlets could impact on dietary and sugar sweetened drink consumption
- Higher proportion of people who live alone

There is almost double the amount of couple family's without children compared to the Victoria average.

This is the first edition of Natimuk's Health and Wellbeing Profile. For this version, we are providing a more in-depth look at chronic disease statistics. In future versions, we will include a page on the outcomes of our 5 Top Things survey. This specific local survey will be Natimuk's opportunity to identify what matters most about health and wellbeing to the people who live here.

HOW DOES NATIMUK COMPARE?

Dementia (inc. Alzheimer's)

Natimuk 5.7% Victoria 0.7%

Kidney disease

Natimuk 1.6% Victoria 0.9%

Lung condition

Natimuk 4.6% Victoria 1.5%

Stroke

Natimuk 4.9% Victoria 0.9%

Cancer (inc. remission)

Natimuk 5.7% Victoria 2.8%

Asthma

Natimuk 8.9% Victoria 8.4%

Diabetes (Type I and Type II)

Natimuk 4.2% Victoria 4.7%

Mental health condition

Natimuk 7.8% Victoria 8.8%

Arthritis

Natimuk 11.9% Victoria 8.0%

Heart disease

Natimuk 9.1% Victoria 3.7%

-\frac{+}{+}

Other long-term conditions

Natimuk 9.7% Victoria 8.0%

PRIORITIES FOR NATIMUK

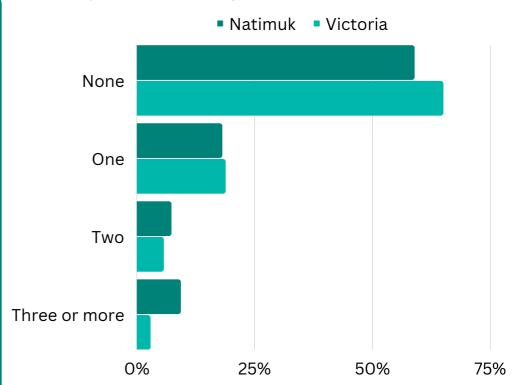
The regional health promotion priorities for the Wimmera and Southern Mallee are:

- Healthy Eating
- Active Living
- Social Connection
- Reduction of Harm from Tobacco and Alcohol

Foundational activities for the WWHS Health Promotion team include:

- Cafe Health
- 3in1 Towards a Healthy Town
- WWHS Community Health & Wellbeing grants projects:
 - Natimuk Unites for Health
 - Natimuk Welcome Dinners
 - Natimuk Community Garden

How many of the above long-term conditions do people have?



Strategic Health Promotion work in Natimuk is governed by the four regional priorities (listed left), but activities in each location are adjusted to local settings.